Surname

Centre Number

Candidate Number

Other Names



GCSE

4232/02

GEOGRAPHY (Specification A) HIGHER TIER UNIT 2: Options Geography

A.M. THURSDAY, 22 May 2014

1 hour 15 minutes

	For Examiner's use only			
	Theme	Maximum Mark	SPaG	Mark Awarded
Section A	7.	20	4	
	8.	20	4	
	9.	20	4	
Section B	10.	20	4	
	11.	20	4	
	12.	20	4	
	Total	60	12	

INSTRUCTIONS TO CANDIDATES

Use black ink or black ball-point pen.

Write your name, centre number and candidate number in the spaces at the top of this page.

Answer **one** question from Section A, **one** from Section B and **one other**.

Answer **no more** than **three** questions.

Write your answers in the spaces provided in this booklet. Where the space is not sufficient for your answer, continue the answer at the back of the book, taking care to number the continuation correctly.

INFORMATION FOR CANDIDATES

The number of marks is given in brackets at the end of each question or part-question.

You are reminded that assessment will take into account the quality of written communication used in your answers that involve extended writing.

In addition, your ability to spell, punctuate and use grammar accurately will be assessed in your answer to the last sub-question of each theme.

SECTION A - PHYSICAL OPTIONS

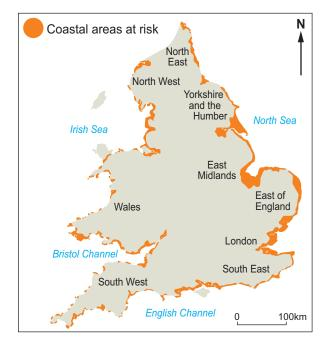
2

Answer at least one question from this section, but no more than two.

Theme 7 – Our Changing Coastline

1. (a) Study the map below which shows coastal areas at risk of a 2 metre rise in sea level.

Coastal areas of Wales and England at risk of a 2 metre rise in sea levels



(i) Describe the locations of the coastal areas most at risk in England and Wales. [2]

> 4232 020003

(ii) Study the pair of photographs below. They show the coastline at Happisburgh, Norfolk, a coastline that is eroding rapidly.

3



Use the photographic evidence to compare the coastline in 2009 with that in 1988.

[4]

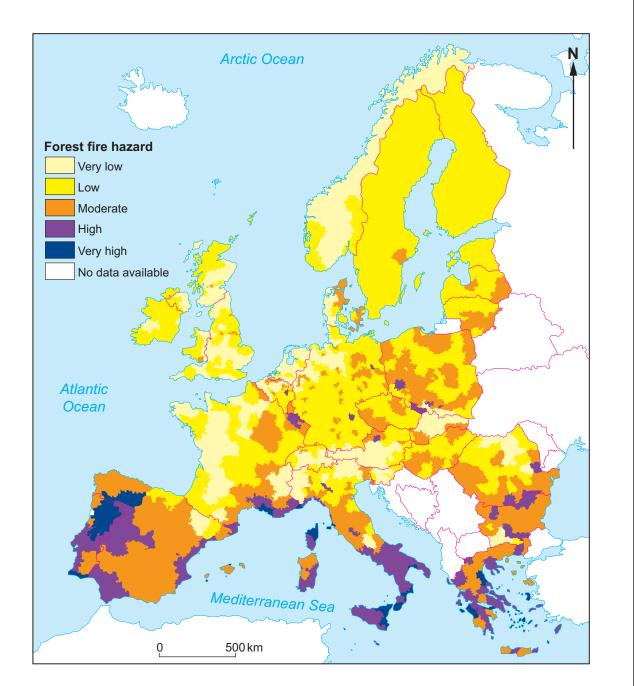
(b) Describe how landforms affect the lives of people Use examples at named place(s) to support your	e living along the coast. answer. [6]	Examiner only

(c)	Explain why named processes lead to the formation of coastal spits.	[8 + 4]	Examiner only
	Marks for spelling, punctuation and the accurate use of grammar are allocated question.	to this	
			8 4
			ß
			4232 02005
•••••			
•••••			

© WJEC CBAC Ltd.

Theme 8 – Weather and Climate

2. (a) The map shows the likely occurrence of forest fires as a natural hazard in Europe.

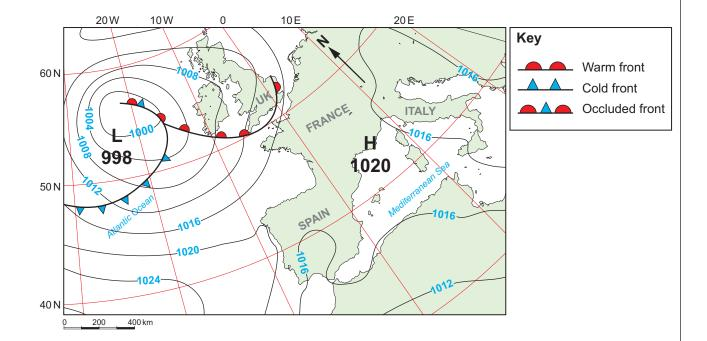


(i) Describe the distribution of areas of Europe that have a high risk of forest fires. [2]

.....

(ii) The weather map shows different air pressure systems over Europe in summer 2012.

Annotate the map to explain how different pressure systems can lead to differences in the amount of forest fires between the UK and other parts of Europe. [4]



Examiner only

(b) The table below shows the estimated cost in US\$ of a tropical storm hitting New York in the United States.

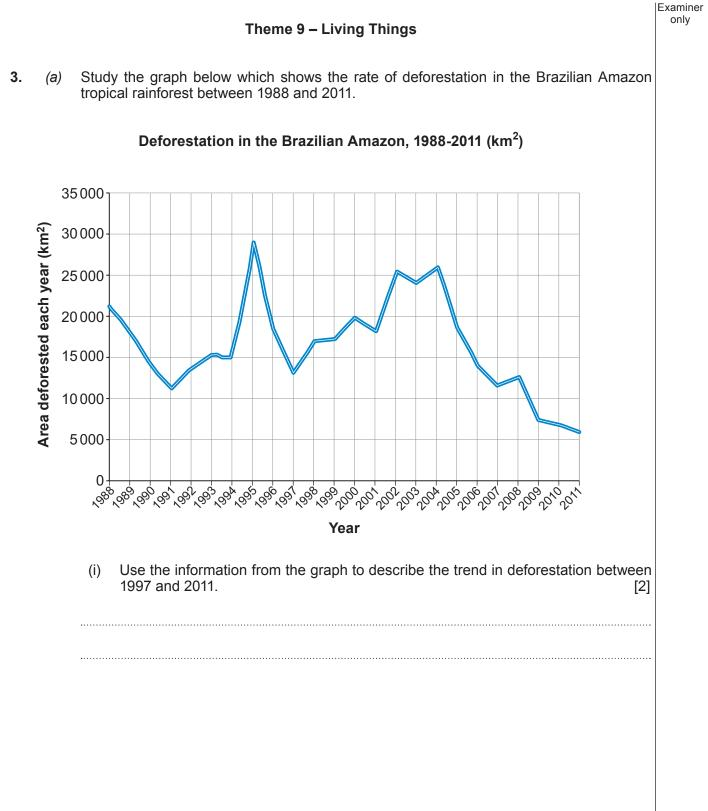
		Cost of the damage		
Storm Type	Wind Speed (km/h)	Storm Centre over City	Storm Centre 50 miles away	Storm Centre 100 miles away
Tropical Storm	61 – 118	Up to 2 billion \$	575 million \$	130 million \$
Category 1 Hurricane	119 – 153	Up to 23 billion \$	6 billion \$	1 billion \$
Category 2 Hurricane	154 – 177	Up to 93 billion \$	25 billion \$	5 billion \$
Category 3 Hurricane	178 – 208	Up to 600 billion \$	160 billion \$	35 billion \$

Use the information and your own knowledge to describe how tropical storms can affect the people and economy in any country you have studied. [6]

only A number of factors affect the weather and climate of the UK. One example is altitude. Explain why different factors create the variations in weather and climate experienced within and around the British Isles. [8 + 4] (C) Marks for spelling, punctuation and the accurate use of grammar are allocated to this question. 8

Examiner

4



(ii) Annotate the satellite image below. Give **two** ways that people are using this ecosystem. Suggest how these uses may affect the ecosystem. [4]



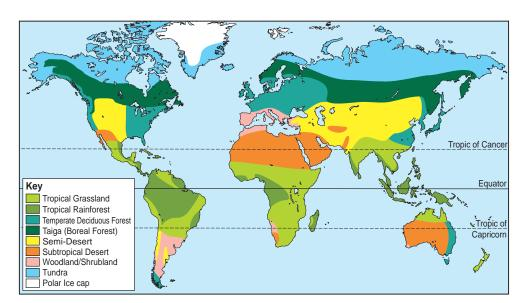
The dark green shows areas of undamaged tropical rainforest

(4232-02)

Examiner only

(b)	The diagram below shows how people may use coastal ecosystems.	Examiner only
	Describe the local consequences of the unsustainable use of an ecosystem on people and the environment. You may refer to any ecosystem you have studied. [6]	
.		
•••••		
•••••		
.		
•••••		
	© WJEC CBAC Ltd. (4232-02)	

(c) Study the map below which shows the global distribution of different ecosystems.



Global distribution of different ecosystems

Describe how the physical environment interacts with living things to produce **different** ecosystems. [8 + 4]

Marks for spelling, punctuation and the accurate use of grammar are allocated to this question.



(4232-02)

14	
	Examiner only

BLANK PAGE

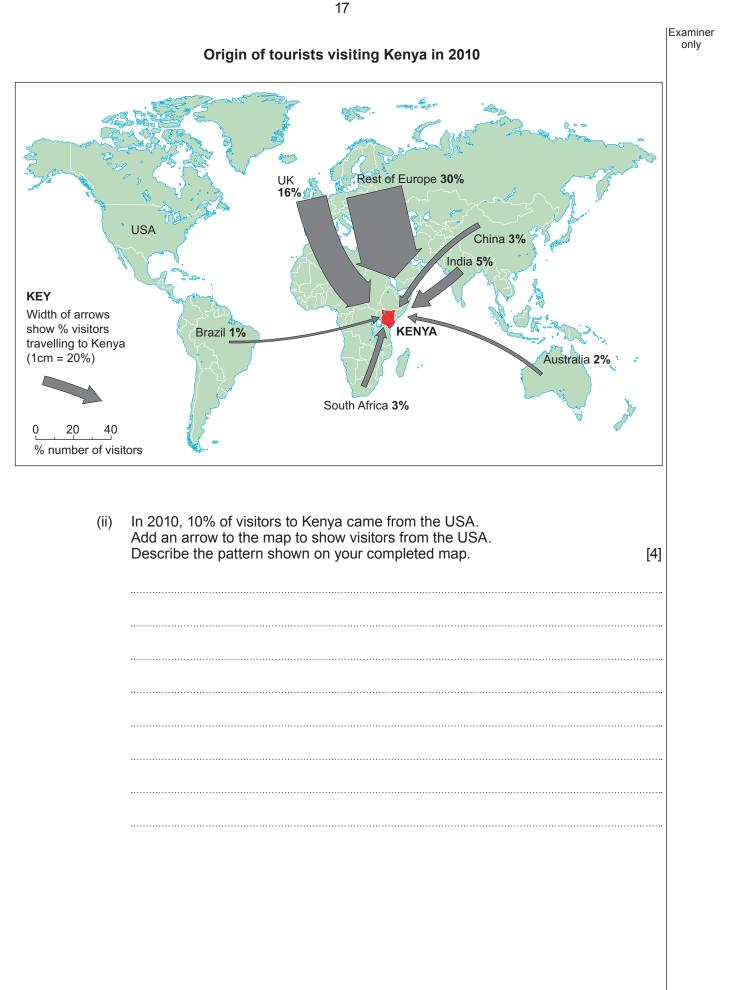
15

Turn over.

SECTION B – HUMAN OPTIONS Answer at least one question from this section, but no more than two. Theme 10 – Tourism Study the graph below. (a) The number of tourists visiting different parts of the world (millions) 1600 Key Number of tourists (millions) 1400 Middle East Africa 1200 Asia and the Pacific 1000 Americas Europe 800 600 400 200 0 1960 1980 1990 2000 1950 1970 2010 Year Describe how the overall trend in tourist arrivals is changing over time. [2] (i)

16

4.



Examiner Explain why attracting large numbers of tourists to sporting events like the Olympic Games or the Football World Cup can have a positive impact on the host country. [6] (b)

only

(C)	Describe how different physical and human factors lead to different forms of tourist development. Use named places to help your answer. [8 + 4]	kam on	nine ly	r
	Marks for spelling, punctuation and the accurate use of grammar are allocated to this question.	8	4	
][]
·····				
·····				
······				
·····				

© WJEC CBAC Ltd.

Examiner only Theme 11 – Retail and Urban Change Study the graph below. 5. (a) Export of flowers from Kenya (by weight) Figures in tonnes 130 000 120 000 110 000 -Flowers (tonnes) 100 000 -90000 80 000 -70000 60 0 00 50000-2006 2007 2008 2009 2010 2011 2012 Year Describe the trend in the export of flowers from Kenya between 2006 and 2012. (i) [2]

© WJEC CBAC Ltd.



- © WJEC CBAC Ltd.
- (4232-02)



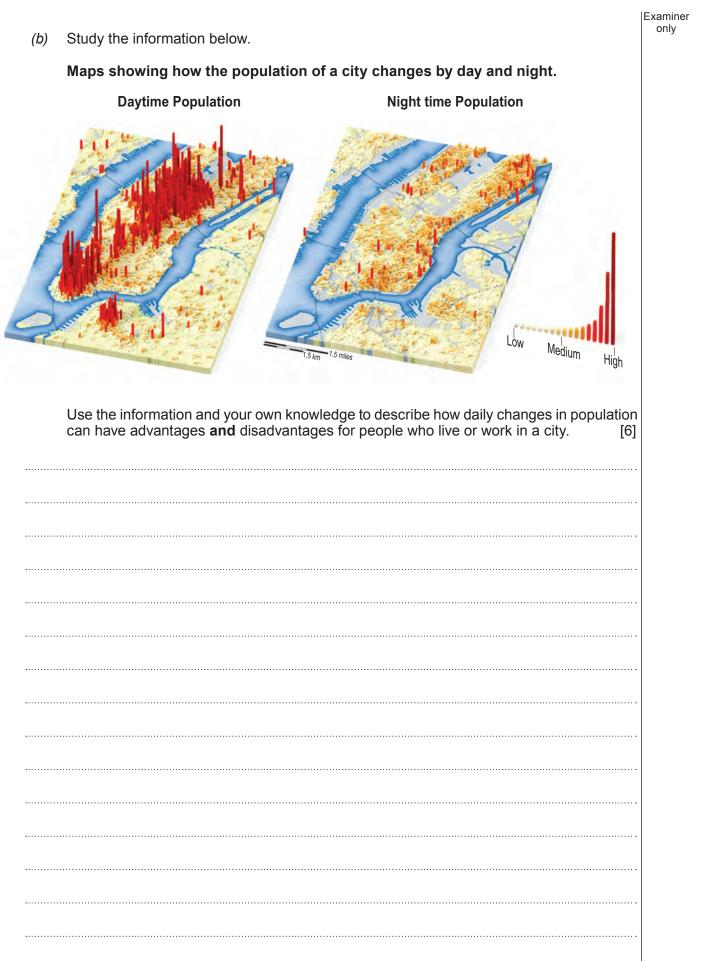
(ii)

© George Philpas / Alamy

21



Examiner only Kenya, an economically developing country, supplies flowers for retail in the UK. Annotate the photographs below to show the impacts on people in Kenya. [4]



Examiner only Retailing is changing fast and UK consumers now have a lot of choice. For example, consumers can buy fresh vegetables that have been grown all over the world. Explain why these changes are having an impact on the environment. (C) Use one or more examples to support your answer. [8 + 4]Marks for spelling, punctuation and the accurate use of grammar are allocated to this question. 8

Theme 12 – Economic Change and Wales

6. (a) Study the table below.

Coal output in England and Wales

	Million tonnes			
		2009	2010	2011
Deep mined	England	7.4	7.3	7.2
	Wales	0.1	0.1	0.1
Surface mining	England	2.1	2.7	2.9
Surface mining	Wales	1.6	1.7	2.1

(i) Describe the trend in coal output between 2009 and 2011.

[2]

(ii) Annotate the photograph to describe the possible social and environmental impacts of surface coal mining in Wales. [4]



(4232-02)

(b) Study the photograph and text below.

£20,000 grants for farm diversification projects in Powys



A dairy farmer has used a grant to produce ice-cream

Describe how traditional patterns of work are changing for many farmers in Wales.	[6]
	••••••
	••••••
·····	•••••

(c)	Explain why secondary employment is mostly located in North East Wales and alo M4 corridor in South Wales. Use one or more examples to support your answer.		Exar or	niner ıly	
	Marks for spelling, punctuation and the accurate use of grammar are allocated question.	to this			
			8	4	
·····					
•••••					
·····					
•••••					
·····					
•••••					

27

END OF PAPER

For continuation only.	Examiner only

For continuation only.	Examiner only

BLANK PAGE

BLANK PAGE